By Alexander Ahrens<sup>1</sup>

### **1. INTRODUCTION**

Though already known to Assyriologists through cuneiform documents from the end of the 19th century, the ancient city of Terqa - identified with the village of 'Ašara on the Middle Euphrates since 1910 and briefly excavated in 1923<sup>2</sup> archaeologically only re-emerged during the 1970s, when regular excvations began at the site under a joint expedition led by Giorgio Buccellati and Marilyn Kelly-Buccellati of the University of California at Los Angeles (Fig. 1).<sup>3</sup> The excavations, which since 1987 continue under the direction of Olivier Rouault of the University of Lyon (Université Lumière, Lyon II), have yielded important archaeological and historical results concerning the history of the Middle Euphrates region and Mesopotamia in general.<sup>4</sup>

Among the 6,637 beads found within the cache in the cella of the Temple of Ninkarrak at Tell 'Ašara/Terqa in 1979–80 (Area C), nine scarabs were discovered.<sup>5</sup> Although the scarabs were already published in a preliminary excavation report as early as 1983, they hardly received scholarly attention and were never included in a chronological or typological assessment. The

scarabs from Terqa represent the easternmost archaeological attestation of this specific type of object found in a sealed deposit dating to the later part of the Middle Bronze Age (i.e. late Old Babylonian period or "Khana Period") discovered so far. It is in this perspective that the scarabs acquire special chronological significance.

# 2. Tell 'Ašara/Terqa and the Temple of Ninkarrak

The temple of Ninkarrak at Terqa, the goddess of good health (the Akkadian "Gula"),<sup>6</sup> is a typical Mesopotamian bent-axis structure, consisting of ceremonial rooms and an administrative sector also used for living (Fig. 2). The temple area yielded several cuneiform documents, not only identifying the temple and its goddess, but also naming a number of kings apparently ruling at Terqa. The temple was reused and remodelled over successive periods and a total of four phases (*phases I–IV*) could be distinguished.<sup>7</sup> To the south of the temple, the so-called "House of Puzurum" – named after the individual attested in most of the documents found there and thus probably its owner or an earlier owner<sup>8</sup> – also

- <sup>7</sup> BUCCELLATI 1988, 50–51; for the pottery, see Kelly-BUC-CELLATI – SHELBY 2007, 120, 123–124.
- <sup>8</sup> Since the contracts found in the house were all opened, i.e. they no longer had current value, Puzurum may no longer have been active at the time the documents were kept in the storeroom, but presumably one of his sons.

German Archaeological Institute, Damascus. This contribution is based on a paper held at the "Workshop on Mesopotamian Chronology", organized by SCIEM 2000, Vienna, 15-16 January 2010. I am indebted to Giorgio Buccellati (Cotsen Institute of Archaeology, University of California, Los Angeles) and Marilyn Kelly-Buccellati (California State University, Los Angeles), the excavators of the Temple of Ninkarrak, for their kind invitation and permission to work on the scarabs. The English manuscript was proof-read by Federico A. Buccellati (Institute of Near Eastern Archaeology, University of Frankfurt). The present article is a preliminary report of the research conducted on the scarabs, a final report with a complete and thorough presentation as well as chronological and typological analysis of all scarabs will be published as part of the final publication of the Temple of Ninkarrak currently prepared by G. Buccellati and M. Kelly-Buccellati (see AHRENS forthc. a; BUCCELLATI – KELLY-BUCCELLATI forthc.).

 <sup>&</sup>lt;sup>2</sup> Thureau-Dangin 1897; 1908; 1909; Herzfeld 1910; Thureau-Dangin – Dhorme 1924.

<sup>&</sup>lt;sup>3</sup> For a detailed historical presentation of the site's exploration see BUCCELLATI – KELLY-BUCCELLATI 1977a; 1977b; 1983; BUCCELLATI 1988; BUCCELLATI – KELLY-BUCCELLATI 1997, 188–190; ROUAULT 2004, 51–53.

<sup>&</sup>lt;sup>4</sup> ROUAULT 1991; 1992, 1994; 1998; 2001; 2004; ANONY-MOUS 2007.

<sup>&</sup>lt;sup>5</sup> For the finds of temple cache, see LIGGETT 1982, 18, pl. 11 (scarabs); BUCCELLATI – KELLY-BUCCELLATI 1980; 1983, 57, figs. III.6 (displaying all beads and scarabs found in the cache, the scarabs are shown on the lower left) and III.7 (displaying seven of the nine scarabs); CHAVALAS 1996, 97; STANCAVAGE in prep.

<sup>&</sup>lt;sup>6</sup> See Frankena – Seidl 1957/71, 695–697.

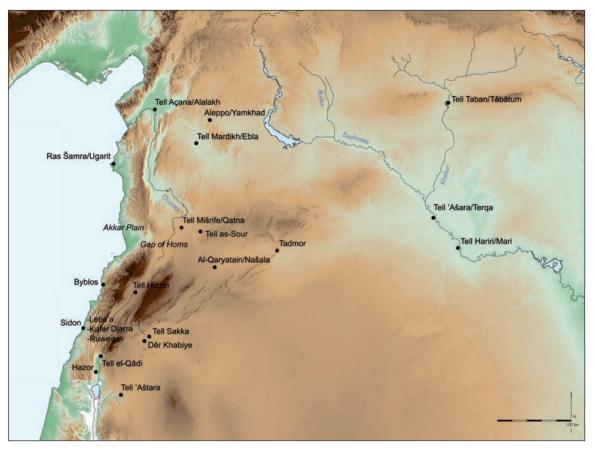


Fig. 1 Map of the northern Levant and northern Mesopotamia showing principal sites mentioned in the text (DAI Damascus, A. Ahrens)




Fig. 2 Aerial view of the Temple of Ninkarrak/Tell 'Ašara during excavation (after BUCCELLATI 1988, 53, fig. 5)

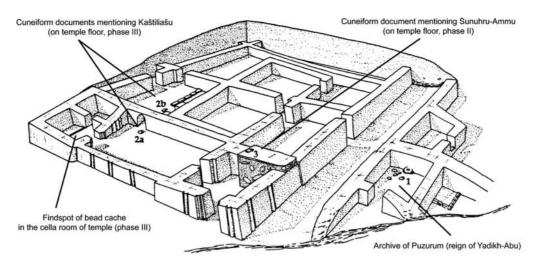


Fig. 3 Isometric reconstruction of the Temple of Ninkarrak and part of the "House of Puzurum" at Terqa/Tell 'Ašara, numbers 2a and 2b indicating the findspots of cuneiform documents mentioning Kaštiliašu on the floor of the phase III temple (after BUCCELLATI 1988, 50, fig. 4, with additions by the author)

yielded several cuneiform documents, which seem to be the earliest dated tablets in this area, dating to the reign of king Yadikh-Abu(m), probably the same king Yadikh-Abu who was defeated by Samsu-iluna of Babylon.9 According the twenty-eighth regnal year name of this king, Samsuiluna of Babylon defeated Yadikh-Abu of Terqa in a military campaign - an event of such importance that it was used to name three successive years. This synchronism thus provides a good basis for the overall reconstruction of the list of kings ruling at Terga during the so-called "Khana period," the period immediately following the destruction and fall of the regional capital Mari by Hammurabi of Babylon. Terqa on the other hand probably became the new political center of the region,<sup>10</sup> its territorial extent in the north including the central region of the Mari kingdom, the Middle Euphrates basin as well as the lower Khabur up to the Khabur triangle;<sup>11</sup> to the

Among the kings mentioned in the texts from the Temple of Ninkarrak is a king with a Kassite name Kaštiliašu, who is attested in two stratified cuneiform documents and two further seal impressions coming from phase III of the temple, as well as three unstratified cuneiform texts (Fig. 3).<sup>14</sup>

In the list of kings from Terqa, Kaštiliašu seems to follow some time after kings Yapah-Sûmû-Abu(m),<sup>15</sup> Isi-Sûmû-Abu(m) and Yadikh-Abu(m),

south, the Khana kingdom at that time certainly bordered the kingdom of Babylon.<sup>12</sup> Chronologically, the documents from Terqa thus cover the periods not covered by the Mari archives. Recent excavations conducted by the French team have led to the discovery of even more cuneiform texts in various areas of the site, confirming the identification of the Temple of Ninkarrak as such and also giving additional new names of hitherto unknown kings ruling at Terqa, thus substantially adding to the list of kings attested at Terqa.<sup>13</sup>

<sup>&</sup>lt;sup>9</sup> ROUAULT 1984, 4; BUCCELLATI 1988, 50. According to the Middle Chronology to have reigned 1749–1712 BC, according to the Low Chronology 1676–1639 BC, see discussion in MEBERT 2009.

<sup>&</sup>lt;sup>10</sup> CHARPIN 2004 (356–360) considers the possibility that the city of Mari maintained its political importance.

<sup>&</sup>lt;sup>11</sup> This extent of the Khana kingdom in the north is now also supported by the recent finds of late Old Babylonian cuneiform documents at Tell Taban (Old Babylonian Tâbâtum) located in the Middle Khabur region. Some of the documents found at Tell Taban are dated by the year names of kings Isi-Sûmû-Abu(m) and Yadikh-Abu(m), hitherto only known from texts

found at Terqa; the documents seem to prove that the city was under the hegemony of these kings, see YAMA-DA 2008, 54–58; SHIBATA – YAMADA 2009; SHIBATA 2010, 217–218, 230.

<sup>&</sup>lt;sup>12</sup> BUCCELLATI 1988, 46–48; PODANY 2002, 12; CHARPIN 2002, 68; 2004, 387–391.

 <sup>&</sup>lt;sup>13</sup> ROUAULT 1998; 2001; 2004; also BUCCELLATI 1988;
 PODANY 1991/93, fig. 1; 2002; CHARPIN 2002; 2004.

<sup>&</sup>lt;sup>14</sup> ROUAULT 1984; BUCCELLATI 1988, 51, tab. 1; CHARPIN 2002, 71–72; 2004, 372–373; RECULEAU 2010, 208.

<sup>&</sup>lt;sup>15</sup> Possibly to be identified with an individual of the same name mentioned in a legal document dealing with a large-scale land transaction from Alalakh level VII also

the first kings attested at Terqa after the fall of Mari<sup>16</sup> (Podany's "Early Khana Period"<sup>17</sup>). As phase III of the Temple of Ninkarrak can be stratigraphically and chronologically linked with the reign of king Kaštiliašu,<sup>18</sup> the scarabs' deposition within the cache must thus be dated to his reign or slightly earlier to the reign of one his immediate predecessors.<sup>19</sup> Following the – albeit ambiguous and in part highly problematic - chronological order of kings attested at Terqa thus far, king Kaštiliašu then possibly would seem to have been a contemporary of the Babylonian kings Samsu-iluna (i.e. at the very the end of his reign), or - more likely - Abiešuh and/or even Ammi-ditana.<sup>20</sup> Kaštiliašu<sup>21</sup> was in turn succeeded by kings Šunuhru-ammu and Ammi-madar (son of Šunuhru-ammu), the last kings of the "Early Khana Period."22

#### **3.** The Scarabs from the Cache<sup>23</sup>

One of the most spectacular finds of the fifth and sixth seasons was a large cache of beads buried in a small pit dug beneath the floor of the altar room or cella. Among the beads, the nine scarabs were discovered. From the findspot of the beads and scarabs it is apparent that the scarabs were conceived as amulets and thus one can say with a high probability that they were not being used for administrative purposes. Perhaps the cache can be best understood either as a repository ("*favis-sa*") in which material related to the cult of the goddess Ninkarrak was deposited at the end of its use, or as a storage space in which the beads were kept as part of the cultic practices carried out. The scarabs and beads were probably clustered in a cloth bag that had completely disintegrated at the time of the cache's discovery.<sup>24</sup>

The scarabs themselves fall into two distinctive typological and chronological groups: the first group consisting of eight smaller scarabs displaying (partly) misrendered hieroglyphic signs of the common and well-known repertoire of such signs on their bases,<sup>25</sup> the second – albeit comprising only one specimen – featuring a rather fanciful variation on the well-known "coiled and woven" pattern on its base (Fig. 4).<sup>26</sup>

All scarabs from the cache are made of steatite (enstatite) and are clearly Levantine in origin, not Egyptian imports. Unfortunately, however, it is not possible to further define their place of manufacture, since the parallels for the specific types attested at Terqa can be found at numerous sites along the Levantine littoral.

The eight smaller scarabs belonging to the first group, measuring approximately  $1.0 \times 1.0$ 

control of a certain Ya<sup>c</sup>usa) might also have ruled before Kaštiliašu, in this scenario also substantially lowering the date for Kaštiliašu in terms of relative and absolute chronology. The evidence supporting this chronological order of kings, which was refuted by PODANY 2002 (43), is still ambiguous and remains to be confirmed; for a summary of the problems pertaining to the chronological order of kings and a discussion, see CHARPIN 2002, 70–72; ROUAULT 2004, 53–56; PRUZSINSZKY 2009, 97–98, table 26.

naming kings Abba-El of Yamkhad/Aleppo and Yarim-Lim of Alalakh; see ROUAULT 1984, 44–47 (TFR 1 8:20); BUCCELLATI 1988, 50–53; CHARPIN 2002, 65; see also NOVÁK 2007, 395–397, figs. 9 and 11.

<sup>&</sup>lt;sup>16</sup> BUCCELLATI 1988, 51; PODANY 1991/1993, 56, fig. 1; 2002; CHARPIN 2002, 64–66; ROUAULT 2004, 54–55. Kings Yapah-Sûmû-Abu(m) and Isi-Sûmû-Abu(m) at the moment being the first kings attested at Terqa after the fall of Mari, thus probably ruling immediately before Yadikh-Abu(m). That Isi-Sûmû-Abu(m) was indeed the predecessor of king Yadikh-Abu(m) is now proven by the cuneiform documents from Tell Taban, see YAMADA 2008, 54–58; 2010, 247-252; SHIBATA – YAMADA 2009, 89–91; SHIBATA 2010.

<sup>&</sup>lt;sup>17</sup> PODANY 2002, chapter 2. The fall of Mari dating 1664 BC according to the Low Chronology, or 1760 BC according to the conventional Middle Chronology.

<sup>&</sup>lt;sup>18</sup> An offering list naming the king was found on the floor sealing the cache, see BUCCELLATI 1988, 50, fig. 4.

<sup>&</sup>lt;sup>19</sup> New documents found at Terqa refer to a king named Zimri-Lim, son of Idi-Abu. Should this Idi-Abu (also written Yadi-Abu) indeed be identified with Yadikh-Abu(m), his son Zimri-Lim would then probably have ruled directly after his father. Furthermore, according to the prosopographical data (summarized in ROUAULT 2004), the probable rulers Kasapan, Kuwari and Hanaya (under

<sup>&</sup>lt;sup>20</sup> CHARPIN 2002, 71–72; 2004, 372–373; RECULEAU 2010, 208; see also COLBOW 2000, 123–124. According to the Low Chronology 1637–1610 BC (Abi-ešuh) and 1609–1573 BC (Ammi-ditana), see MEBERT 2009; for the kings, see PIENTKA 1998.

<sup>&</sup>lt;sup>21</sup> CHARPIN (2002, 71) is of the opinion that "Kaštiliašu régna sons doute environ une decénnie après les textes les plus récentes de Yadih-Abum (...)."

 <sup>&</sup>lt;sup>22</sup> BUCCELLATI 1988, 51, tab. 1; PODANY 1991/93, 56, fig. 1;
 2002; CHARPIN 2002, 72; ROUAULT 2004, 54.

<sup>&</sup>lt;sup>23</sup> See AHRENS forthcoming a for a more detailed and thorough presentation of the scarabs.

<sup>&</sup>lt;sup>24</sup> Buccellati – Kelly-Buccellati 1980; Buccellati – Kelly-Buccellati 1997, 190.

 $<sup>^{25}\,</sup>$  Ben-Tor 2009.

<sup>&</sup>lt;sup>26</sup> Typological features referred to in the text according to TUFNELL 1984.



Fig. 4 The scarabs from the Temple of Ninkarrak/Tell 'Ašara (Photo courtesy of International Institute for Mesopotamian Area Studies, IIMAS)

 $\times 0.5$  cm, all share distinctive typological features which altogether make it highly plausible that they were manufactured in one workshop and suggest a short time span of production (belonging to this group are also two hitherto unpublished scarabs from the cache<sup>27</sup>). Among the scarabs from this group, one peculiar "double scarab" is also of interest.<sup>28</sup> The small size of these scarabs, almost half of the general "standard" size of scarabs, might additionally underline their amuletic character, possibly used for funerary contexts. The hieroglpyhic signs on the scarabs are poorly executed and sometimes apparently misunderstood, also emphasizing their Levantine manufacture.<sup>29</sup> According to their typological features – almost all with variations of "tpe B" (B2) heads, e9–e11 sides and plain backs (O)<sup>30</sup> –, these scarabs seem to date to

<sup>&</sup>lt;sup>27</sup> See Ahrens forthcoming a.

<sup>&</sup>lt;sup>28</sup> Parallels of this specific type of scarab are found at Byblos, see DUNAND 1937/39, 94, pl. CXXX: nos. 1382, 1383 and 1384 (levels I/II), dating to the 13<sup>th</sup>-15<sup>th</sup> Dynasty; see KEEL 1995, 61–62, chapter *IVA.1.1.5* (§ 131).

<sup>&</sup>lt;sup>29</sup> BEN-TOR 1997, 171–175; see BEN-TOR 2009 for a compilation of these misrendered hieroglyphic signs.

<sup>&</sup>lt;sup>30</sup> The double scarab from this group exceptionally features a unique horizontal and vertical line dividing the pronotum and the elytra.

the MB IIB period<sup>31</sup> (roughly contemporary with the 13<sup>th</sup>–early 15<sup>th</sup> Dynasties).<sup>32</sup> Among others, parallels for these specific scarabs are attested at the sites of Sidon,<sup>33</sup> Byblos,<sup>34</sup> Ugarit<sup>35</sup> in the northern Levant, and Tell el-ʿAjjul<sup>36</sup> in the southern Levant.

The larger design scarab from the cache, belonging to the second typological group, measures  $2.1 \times 1.45 \times 1.0$  cm, and clearly dates later than the group of smaller scarabs.<sup>37</sup> The scarab's base design shows a distinctive version of the so-called "coiled and woven pattern" (convoluted coils with two ropes and two central x-crosses)<sup>38</sup> with balancing elements repeated at each side of the base design. A "twisted" or "barred strand" ("rope border") encompasses the convoluted coil pattern.<sup>39</sup> Altogether, its typological features - B6 head, d5 side, plain back (O), and the base design - chronologically place it not earlier than ca. 1650/40 BC, i.e. the MB IIB/C period (roughly contemporary with the 15<sup>th</sup> Dynasty in Egypt).<sup>40</sup> Parallels of this specific type are also attested at other sites, e.g. at 'Amman,<sup>41</sup> Tell el-'Ajjul,<sup>42</sup> and Gezer.<sup>43</sup>

- <sup>36</sup> Keel 1997, 374–375: 794, 386–387: 827.
- <sup>37</sup> See BEN-TOR 2007, 170, pl. 88: 7, 27, 31, 40, 41, 44, 50;
  pl. 89: 1, 4 ("Late Palestinian Series").
- <sup>38</sup> Tufnell's design class 6B2a (TUFNELL 1984, 125–127, 306, pl. XXIV, "Convoluted coils"; "Convoluted knot-like, central X-cross"). Given the many variations of this specific pattern, Tufnell points out that "the infi-

# 4. Amuletic Function and Meaning of the Scarabs

It is quite obvious by the findspot and the context in which the objects were actually found at Terqa that all of the scarabs discussed here were not used as actual seals within an administrative context, but were rather conceived as amulets with a "protective" character. With all probability, even before the scarabs reached Terqa they were used as such.

Although exact comparisons are elusive, the hieroglyphic signs used in some of the scarabs' base designs clearly display an assorted arrangement of (partially misrendered) signs generally pertaining to "happiness," "beauty" or "good fortune" (*nfr*, Gardiner sign list F 35) and "protection" (*s3*, Gardiner sign list V 17) within the context of ordinary life. Coupled with the sign *nb* (Gardiner sign list V 30, lit. meaning "all" or "every") the arrangement of these signs thus could also well be read as meaning "all protection" (*s3 nb*) and "all health" (*nfr nb*) and the like in a pious or devout

nite variety of detail in these designs makes them difficult to classify and to describe" (TUFNELL 1984, 125).

<sup>&</sup>lt;sup>31</sup> The chronological system adopted here, primarily for reasons of better applicability to the terminology used by current scarab research, is that of the southern Levant generally following Albright's terminology (ALBRIGHT 1965; 1966; 1973), with periods MB IIA and MB IIB/C roughly correlating with MB I–II (and related subdivisions) in the northern Levant (Syria); see MATTHIAE 1981; GERSTENBLITH 1983, 2–3, tab. 1; NIGRO 2002; 2009, tab. 2; BIETAK 2002, fig. 15.

<sup>&</sup>lt;sup>32</sup> The scarabs typologically vaguely resembling scarabs from the so-called "B2-head-group" recently put forward by KEEL 2004, 81–98 (§ 4), figs. 33–62; see also BEN-TOR 2007, 151.

<sup>&</sup>lt;sup>33</sup> CONTENAU 1924, pl. XXXIV: c (from Kafer Djarra); GUIGUES 1937, fig. 42 (from Lébé<sup>c</sup>a); TUFNELL 1975/76, 8: no. 5 (from Ruweise); MLINAR 2004, 153 (.3, scarab no. 4077/870; measurements: 1.0 × 0.7 × 0.4 cm); LOF-FET 2003, 28; 2004, 150; see also MLINAR 2009, 40–42, fig. 18 (with further parallels).

<sup>&</sup>lt;sup>34</sup> DUNAND 1937/39, 94, pl. CXXX: 1382 and 1384 (from levels I/II, ~13<sup>th</sup> Dynasty).

<sup>&</sup>lt;sup>35</sup> SCHAEFFER 1932, pl. XI: 2 (from niveau II, "Middle Bronze Age"); SCHAEFFER 1939, 70, fig. 59: 9710.

<sup>&</sup>lt;sup>99</sup> See Tufnell's base design classes 8A and 8B (TUFNELL 1984, 131, pls. XXXIV–XXXV, "Rope borders – twisted/barred strand"), BEN-TOR 2007, 146, pl. 62: 9–22; 174, pl. 94: 4–40; FISCHER – KEEL 1995, 141.

<sup>&</sup>lt;sup>40</sup> HORNUNG – STAEHELIN 1976, 358: 856, pl. 95 (cowroid, Hyksos period); PETRIE 1925, pl. VIII: 145/146 (head, back, and sides not depicted); ROWE 1936, pls. II: 82, III: 88 (Hyksos period), from museum collections.

<sup>&</sup>lt;sup>41</sup> WARD 1966, 10, pl. XX: J 9377; EGGLER – KEEL 2006, 28–29: 31. The scarab comes from the late Middle Bronze Age "Cave II" in the area of the citadel of 'Amman (Ğabal al-Qal'a, Group B). Apart from the base design, also the scarab's typological features are almost identical to the scarab found at Terqa.

<sup>&</sup>lt;sup>42</sup> Unfortunately, the back and side of the scarabs are not depicted. Also, the stratigraphic sequence of the site is problematic. For the scarabs, see PETRIE 1931, pl. XIII: 62 (from level I/II, probably 15<sup>th</sup> Dynasty, see KEEL 1997, 104–105); MACKAY – MURRAY 1952, pl. 10: 149; TUFNELL 1984, 306–307, pl. XXIV: 2102 (two ropes), pl. III: 1096; PETRIE 1934, pl. IX: 296, photo pl. 68 (with three ropes); KEEL 1997, 136–137: 94; 396–397: 857; 503: 1175 with a description of the scarabs' findspots and further references.

<sup>&</sup>lt;sup>43</sup> MACALISTER 1912, pl. 205a: 1; pl. 209: 1. The date of the context is highly problematic. Among the parallels, the two scarabs show the convoluted coil pattern with two x-crosses together with a twisted rope border.

sense.<sup>44</sup> Other signs and motifs used on the scarabs are clearly only to be seen as "decorative fillings" or misrendered signs of Levantine origin.45 As even in Egypt these specific hieroglyphic signs were almost exclusively used for the base design decorations of scarab amulets during the entire Middle Bronze Age, the presence of such hieroglpyhs and motifs on the scarabs found at Terqa is hardly surprising and thus reflects the common and well-known repertoire of signs used for these amulets. However, it may seem too far-fetched to actually believe that the hieroglyphs as such were correctly understood at Terqa, given the scarce evidence of Egyptian imports (and therefore knowledge of the signs' actual meaning) in this region during the late Middle Bronze Age. The findspot of the scarabs, on the other hand - amidst thousands of other amuletic beads deposited within a temple of the goddess of well-being -, may suggest that this was not the case and that the hieroglyphs were in fact understood correctly. Maybe the scarabs' actual "meaning" and "function" was somehow transmitted and conveyed to Terqa by the place of origin of the objects (probably via direct connections with the west, see below,  $\S$  6).

Nonetheless, apart from the amuletic value of the scarabs, the "exotic character" of these foreign objects certainly additionally enhanced their value and added to their worth. As the scarab seal as such was not part of the indigenous material culture of Middle Bronze Age Mesopotamia, to which Terqa clearly culturally belonged, these objects must have stood out among the other objects deposited in the cache. Also, the fact that only a mere nine scarabs among the thousands of beads were found, attests to their singularity in the region during the period.

# 5. THE CHRONOLOGICAL IMPLICATIONS OF THE SCARABS

It is evident, of course, that the scarabs cannot be used to securely prove or reject any of the chronological systems currently debated and in use on the basis of their chronology and typology alone. However, given the results of the current scarab research conducted in Egypt and also the Levant during the last decades - especially pertaining to typological and chronological questions as well as absolute dates<sup>46</sup> – the scarabs from the cache may, after all, also be used to at least scrutinize the use of a certain chronology. In this regard, the scarabs from the cache, especially the large design scarab with the "coiled and woven" pattern, may support a low chronology, since it - taking into account the dating of other parallels of this type<sup>47</sup> – most probably cannot date before ca. 1650/40 BC and thus gives a *terminus post quem* for the deposition of the objects inside the cache, dating king Kaštiliašu to at least the middle, if not the end of the 17<sup>th</sup> century BC (i.e. ± 1600 BC). Obviously, in this scenario Kaštiliašu could also have reigned even later than 1600 BC, since the scarabs may have been of some age when they were finally deposited in the cache of the temple.48 Accepting this, the Middle Chronology - placing Kaštiliašu more or less conveniently around  $\pm$  1700 BC – could not be supported any longer, not to speak of the High Chronology, although this is still largely hampered by the uncertain number and sequence of kings between Yadikh-Abu(m) and Kaštiliašu.<sup>49</sup> However,

<sup>&</sup>lt;sup>44</sup> KEEL 1997, iv ("Introduction").

<sup>&</sup>lt;sup>45</sup> Ben-Tor 1997, 171–175; Ben-Tor 2009.

<sup>&</sup>lt;sup>46</sup> For the results of the recent scarab research, see KEEL 1995, 31–35; 2004; WEINSTEIN 1996; MLINAR 2001; 2004b; BEN-TOR 1997; 1998; 2003; 2004a, 20–22; 2004b; 2007; 2010.

<sup>&</sup>lt;sup>47</sup> See above, § 3; see also AHRENS forthcoming a.

<sup>&</sup>lt;sup>48</sup> This is also demonstrated by the group of smaller scarabs which seem to predate the large scarab. It is possible, though by no means proven, that all scarabs reached Terqa together as a group, thus consisting of scarabs of at least two different production periods. A second possibility could be that the scarabs reached the site at different periods and only later were deposited together in the cache. Given the date of the large scarab and its *terminus ante quem non* for the scarabs' deposition, the chronological implications of the

scarabs for the reign of Kaštiliašu remain the same. A further problem is the unknown length of his reign; see Charpin 2002, 71–72.

<sup>&</sup>lt;sup>49</sup> Interestingly, additional support for a low chronology was also put forward on the basis of the glyptic evidence from Terqa, see GUALANDI 1997; 1998; see also COLBOW 2000, 123–125. Also arguing for a low chronology is DIETRICH 2003, 643–644; see also BEN-TOR 2004. PODANY (2002, 1, footnote 4) uses the Middle Chronology, although she thinks "it is almost certainly wrong;" see, however, also the doubts expressed by CHARPIN 2002, 73–74. For the chronological implications of the glyptic material from Terqa also see PODANY 1991/93, 55–56; COLBOW *apud* PODANY *et al.* 1991/93, 40–45; for a recent review and thorough compilation of the problems pertaining to Mesopotamian chronology in the 2<sup>nd</sup> millennium BC, see PRUZSINSZKY 2005; 2009. In this regard, a

which of the many "Low Chronologies" currently debated or in use then must be considered the most likely candidate, of course, cannot be decided on the basis of the scarabs alone.

### 6. QUESTIONS OF ORIGIN

Although it is a moot point to try to track down the exact place of origin and route by which the scarabs may have reached Terqa, some general considerations and new archaeological evidence might shed new light on the existing networks of the late Middle Bronze Age, connecting Mesopotamia with the Levantine littoral and beyond (Fig. 1).

New historical and inscriptional evidence now links the Middle Euphrates region with the region of Damascus, in the Old Babylonian period (Middle Bronze Age) known to have been part of a political entity or region referred to as "Apum."<sup>50</sup> In spring 2008, a cuneiform tablet in Old Babylonian script was found in a Middle Bronze Age palatial building at Tell Sakka,<sup>51</sup> some 18 km south-east of modern Damascus, mentioning king Zimri-Lim (apparently that of Old Babylonian Mari,<sup>52</sup> although a late Old Babylonian ruler with that name now also seems to

short mention should also be made of the famous "Byblos synchonism," i.e. the relief naming, in hieroglpyhs, a Byblite ruler named Entin (= probably Yantin- Ammu) and Neferhotep I of the 13th Dynasty. As this Yantin-'Ammu (buried in royal tomb IV at Byblos?) is with all probability also mentioned in a letter from Mari during the reign of Zimri-Lim, this would provide evidence for the contemporaneity of king Zimri-Lim of Mari with the Egyptian 13th Dynasty. The period following the fall of Mari would then be roughly contemporary with the Second Intermediate Period in Egypt, see ALBRIGHT 1945; 1964, 39-42. However, while the relief generally does not negate a proposed low chronology, it also cannot help to refine it further since Zimri-Lim could have been either an older or younger contemporary of Yantin-'Ammu. The relief therefore could then support either a middle or a low chronology, see already KITCHEN 1967; GERSTENBLITH 1983, 102; WARBURTON 2000, 63 (note 14).

- <sup>50</sup> The region apparently being mentioned in the corpus of the late Middle Kingdom Execration Texts from Saqqara (~late 12<sup>th</sup>/early 13<sup>th</sup> Dynasty), see POSENER 1940, 81–82: E 33/E 34; ALBRIGHT 1941; PITARD 1986, 73–77; 1987, 36–42; Apum possibly also including parts of the Beqa<sup>c</sup>a Valley as early as the Middle Bronze Age (in the Late Bronze Age referred to as Upe/Ubi and variations), see ZIEGLER 2007, 314–315, *3.8.*
- <sup>51</sup> The information on the cuneiform tablet from Tell Sakka and its content was kindly provided by Ahmad F.

be attested at Terqa<sup>53</sup>). Unfortunately, an ancient name for the site of Tell Sakka is apparently not given or preserved in the cuneiform letter. However, the mere fact that the letter was sent to Tell Sakka/Apum from the region of the Middle Euphrates valley highlights the importance of the Damascene Basin as a potential trading post and passageway for goods coming from the west to the regions farther east and vice versa, connecting the Euphrates region and Mesopotamia with the west. Furthermore, the palatial building at Tell Sakka also features highly Egyptianizing wall paintings, clearly indicating knowledge of Egyptian iconography and motifs that were probably transmitted to the site via the Levantine littoral.<sup>54</sup> From the Damascene Basin westwards, one route would have followed the Barada river upstream, turning westwards into the Bega'a Valley. From here, routes would then have continued via the "Pass of Gezzin" located at the southern end of the Beqa'a Valley, reaching Tyre and Sidon along the coast, or directly southwards via Tell el-Qādi (Tel Dan), the Hule Basin and Hazor<sup>55</sup> into northern Palestine. From the Beqa<sup>c</sup>a Valley, a further route westwards over the Lebanon mountain range (via Tell Hizzin?)<sup>56</sup> would have

- <sup>52</sup> Concerning Zimri-Lim's relations with the Levant, he is known to have visited Ugarit, and also received a gold bowl from the Byblite ruler Yantin-<sup>5</sup>ammu, see DOSSIN 1939, 109–111; ALBRIGHT 1945, 9–10; 1964, 41; VILLARD 1986, 39 (ARMT, 25, 48). Diplomatic relations between Mari and Byblos during the Old Babylonian period existed, but were probably only of sporadic nature. However, as even Hazor in northern Palestine is frequently mentioned in the Mari archives, the far-flung diplomatic relations of Zimri-Lim would thus certainly not preclude connections with the Damascene Basin during his reign, see VAN KOPPEN 2007.
- <sup>53</sup> ROUAULT 2004, 54–55 (see also footnote 19 in the present article).
- <sup>54</sup> TARAQJI 1999; 2008; BIETAK 2007; see SADER 2009 for the wall paintings from coastal Tell el-Burak.
- <sup>55</sup> MAEIR 2000; BEN-TOR 2004; VAN KOPPEN 2007.
- <sup>56</sup> CHÉHAB 1949–50; 1968; 1983; SADER 2010; GENZ SADER in press; see AHRENS forthcoming b for a reassessment of the Egyptian finds from the site, including a late Middle Bronze Age scarab of the "anra-type."

Taraqji (DGAMS Damascus), the excavator of Tell Sakka. Additional information on the tablet and its findspot was also given at the conference "*Qatna and the Networks of Bronze Age 'Globalism'*" held at Stuttgart, 17–20 October 2009. For the site of Tell Sakka and its wall paintings, see TARAQII 1999; 2008; see also NICOLLE 2002.

reached the other important northern Levantine cities along the coast, i.e. Beirut and Byblos. Additionally, further routes connecting the region of the Damascene Basin with the southern Levant and Palestine certainly existed, e.g. via Tell 'Aštara in southern Syria and the Yarmouk Valley.<sup>57</sup> In this light, the scarabs found at Terqa may well be seen as goods coming from the Levantine littoral and reaching the site via the Damascene Basin.<sup>58</sup> However, a northern route, connecting the coastal regions of the northern Levant with the Middle Euphrates region via the Akkar plain, the "Gap of Homs," Qatna,<sup>59</sup> Tell as-Sour<sup>60</sup> and Tadmor, or perhaps even via Ras Shamra/Ugarit, Aleppo/Halab and then downstream the Euphrates river<sup>61</sup> – thus altogether bypassing the Damascene Basin - would certainly also seem plausible for the scarabs' arrival at Tell 'Ašara/Terqa.

That connections between Egypt and southern Mesopotamia actually existed during the Hyksos period may now be proven by the small fragment of a late Old Babylonian cuneiform tablet that was recently found within the filling of a well connected to a late Middle Bronze Age palace of the Hyksos rulers at Tell el-Dab<sup>c</sup>a/Avaris, probably the palace of Khayan,<sup>62</sup> in the eastern Nile Delta (late 15<sup>th</sup> Dynasty).<sup>63</sup> The fragment of the tablet apparently seems to originally have come from southern Mesopotamia (i.e. Babylonia), according to its paleography,<sup>64</sup> and may thus link together the two regions more closely than previously hypothesized for this early stage in history.65 It is also clear that the tablet, coming from southern Mesopotamia, would have passed the regions of inland Syria and the Levantine littoral first before reaching Egypt, therefore also connecting the Levantine regions with both Mesopotamia and Egypt during at least the Hyksos period, and possibly even earlier. In this scenario, the region of the Eastern Mediterranean, especially the important ports along the coast, would have served as a "mediator" between Egypt and Mesopotamia.

### 7. SUMMARY

The scarabs from the cache in the Temple of Ninkarrak represent a rare group of *aegyptiaca* in a Mesopotamian context dating to the first half of the 2<sup>nd</sup> millennium BC. They were most likely manufactured in the Levant, probably somewhere along the Levantine littoral - although this is without definite proof. Apart from their general amuletic value, which is clearly stressed by their findspot among thousands of beads and other "good luck charms" found in the cache, the scarabs probably also were conceived as "foreign" and rather "exotic" objects in the eyes of the inhabitants of late Old Babylonian Terga which - according to the material culture was clearly deeply rooted in a Mesopotamian tradition, thus additionally enhancing their value. Recent excavations in Egypt, the different regions of the Levant as well as Mesopotamia have shed new light on the intercultural connections between these regions and may attest to the far-reaching exchange of both objects and ideas that took place as early as the late Middle Bronze Age.

The scarabs found in the cache of the temple of Ninkarrak at Terqa therefore may give a small additional example of this exchange of goods that took place between the regions of Mesopotamia, the eastern Mediterranean and ultimately also Egypt during the end of the first half of the 2<sup>nd</sup> millennium BC. Future discoveries may show whether these contacts were only of sporadic or permanent nature.

- <sup>61</sup> For this route, see VILLARD 1986, 395.
- <sup>62</sup> BIETAK FORSTNER-MÜLLER 2009, 93–106, figs. 1–4; SAR-TORI 2009; see also BIETAK 2010.
- <sup>63</sup> For the findspot of the fragment, see BIETAK FORSTNER-MÜLLER 2009, 106–108, figs. 21, 22.
- <sup>64</sup> VAN KOPPEN RADNER 2009 (*apud* BIETAK FORSTNER-MÜLLER 2009), 115–118.
- <sup>65</sup> The lion of Khayan sold at Baghdad may now also be seen in a different light, see STOCK 1963, 75–76.

<sup>&</sup>lt;sup>57</sup> For the site of Tell 'Aštara, see ABOU ASSAF 1968; 1969.
<sup>58</sup> From the Damascene Basin ("Apum") eastwards, this route would then probably also have touched Našala (modern al-Qaryatain, see JOANNÉS 1997, 402; ZIEGLER 2007, 313–314, *3.3*) and the oasis of Tadmor (Palmyra, see JOANNÉS 1997) before finally reaching the region of the Euphrates. See DOSSIN 1954/55 for an Old Babylonian cylinder seal found at Dêr Khabiye (south-west of Damascus) also attesting to an apparent exchange of goods that took place between the Euphrates region/ Mesopotamia and the Damascene Basin. For the Old Babylonian trade routes in general, see also VAN KOPPEN 2007; JOSEPHSON HESSE 2008, 40–41; PODANY 2010.

<sup>&</sup>lt;sup>59</sup> For scarabs and scarab impressions from the site, see AHRENS 2003.

<sup>&</sup>lt;sup>60</sup> Tallon 1956; Moussli 1985; Burke 2008, 219–220.

## Bibliography

Abou Assaf, A.

- 1968 Tell Aschtara in Süd Syrien: Erste Kampagne 1966, AAAS 18, 103–112.
- 1969 Tell Aschtara: Zweite Kampagne 1967, AAAS 19, 101–108.

#### AHRENS, A.

- 2003 Skarabäen und Skarabäenabdrücke aus Tall Mišrife/Qatna. Einige Beobachtungen zum interkulturellen Austausch zwischen der Levante und Ägypten, *UF* 35, 1–27.
- 2006 A Journey's End Two Stone Vessels with Hieroglyphic Inscriptions from the Royal Tomb at Tell Mišrife/Qatna, E&L 16, 15–36.
- forthc. a The Scarabs from the Ninkarrak Temple Cache at Tell 'Ashara/Terqa: Aegyptiaca in a Mesopotamian City of the Late Old Babylonian Period (Khana Period), in: G. BUCCELLATI and M. KELLY-BUCCELLATI (eds.), *Terqa Excavation Reports: Area C, The Temple of Ninkarrak and the "House of Puzurum,*" Terqa Final Reports, Bibliotheca Mesopotamica, Malibu.
- forthc. b The Egyptian Objects from Tell Hizzin: A Historical and Archaeological Reassessment, in: H. GENZ – H. SADER (eds.), *Tell Hizzin Publication Project, BAAL* hors-série, Beirut.
- in prep. "A Hyksos Connection?" New Evidence for a Possible Date of Dispatch of Some of the Egyptian Objects Found in the Northern Levant.

ALBRIGHT, W.F.

- 1941 The Land of Damascus Between 1850 and 1750 B.C., *BASOR* 83, 30–36.
- 1945 An Indirect Synchronism Between Egpyt and Mesopotamia, cir. 1730 B.C., *BASOR* 99, 9–18.
- 1964 The Eighteenth-Century Princes of Byblos and the Chronology of Middle Bronze, BASOR 176, 38–46.
- Some Remarks on the Archaeological Chronology of Palestine before about 1500 B.C., 47–60, in: R.W. EHRICH (ed.), *Chronologies in Old World Archaeology*, Chicago.
- 1966 Remarks on the Chronology of Early Bronze IV Middle Bronze II A in Phoenicia and Syria-Palestine, BASOR 184, 26–35.
- 1973 The Historical Framework of Palestinian Archaeology Between 2100 and 1600 B.C. (E.B. IV, M.B. I, M.B. IIA–B), *BASOR* 209, 12–18.
- ANONYMOUS
- 2007 Bibliographie récente sur Terqa (archéologie): titres parus à partir de 1997, 331–332, in: J.-C. MAR-GUERON, O. ROUAULT and P. LOMBARD (eds.), Akh Purattim – Les rives de l'Euphrate 1: Mémoires d'archéologie et d'histoire régionales interdisciplinaires, Lyon.

BAGH, T.

2004 Early Middle Kingdom Seals and Sealings from Abu Ghalib in the Western Nile Delta: Observations, 13–25, in: M. BIETAK and E. CZERNY (eds.) 2004.

BEN-TOR, A.

2004 Hazor and Chronology,  $E \mathcal{C} L 14$ , 45–67.

BEN-TOR, D.

- 1997 The Relations between Egypt and Palestine in the Middle Kingdom as Reflected by Contemporary Canaanite Scarabs, *IEJ* 47/3–4, 162–189.
- 1998 The Absolute Date of the Montet Jar Scarabs, 1–17, in: L.H. LESKO (ed.), Ancient Egyptian and Mediterranean Studies. In Memory of William A. Ward, Providence.
- 2003 Egyptian-Levantine Relations and Chronology in the Middle Bronze Age: Scarab Research, 239–248, in: M. BIETAK (ed.), The Synchronisation of Civilisations in the Eastern Mediterranean in the Second Millennium B.C. II, Proceedings of the SCIEM 2000–EuroConference, Haindorf, 2<sup>nd</sup> of May–7<sup>th</sup> of May 2001, CChEM 4, Vienna.
- 2004a Two Royal-Name Scarabs of King Amenemhat II from Dahshur, *MMJ* 39, 17–33.
- 2004b Second Intermediate Period Scarabs from Egypt and Palestine: Historical and Chronological Implications, 27–42, in: BIETAK – CZERNY 2004.
- 2007 Scarabs, Chronology, and Interconnections. Egypt and Palestine in the Second Intermediate Period, OBO SA 27, Fribourg/Göttingen.
- 2009 Pseudo Hieroglyphs on Middle Bronze Age Canaanite Scarabs, in: P. ANDRÁSSY, J. BUDKA and F. KAMMERZELL (eds.), Non-Textual Marking Systems, Writing and Pseudo Script from Prehistory to Present Times, Lingua Aegyptiaca – Studia Monographica 8, Göttingen, 83–100.
- 2010 Sequences and Chronology of Second Intermediate Period Royal-Name Scarabs, Based on Excavated Series from Egypt and the Levant, in: M. MARÉE (ed.), The Second Intermediate Period (Thirteenth–Seventeenth Dynasties): Current Research, Future Prospects, OLA 192, Leuven, 91–108.

BIETAK, M.

- 2002 Relative and Absolute Chronology of the Middle Bronze Age: Comments on the Present State of Research, 29–42, in: M. BIETAK (ed.), The Middle Bronze Age in the Levant: Proceedings of an International Conference on MB IIA Ceramic Material, Vienna, 24<sup>th</sup>-26<sup>th</sup> of January 2001, CCHEM 3, Vienna.
- 2007 Bronze Age Paintings in the Levant: Chronological and Cultural Implications, 269–300, in: M. BIETAK and E. CZERNY (eds.), 2007.
- 2010 From Where Came the Hyksos and Where Did They Go?, 139–182, in: M. MARÉE (ed.), *The Second*

Intermediate Period (Thirteenth-Seventeenth Dynasties): Current Research, Future Prospects, OLA 192, Leuven.

BIETAK, M., and CZERNY, E. (eds.)

- 2004 Scarabs of the 2<sup>nd</sup> Millennium B.C. from Egypt, Nubia, Crete and the Levant: Chronological and Historical Implications, Papers of a Symposium, Vienna, 10<sup>th</sup>– 13<sup>th</sup> January 2002, CChEM 8, Vienna.
- 2007 The Synchronisation of Civiliations in the Eastern Mediterranean in the Second Millennium B.C. III. Proceedings of the SCIEM 2000–2<sup>nd</sup> Euro Conference, Vienna, 28<sup>th</sup> of May–1<sup>st</sup> of June 2003, CChEM 9, Vienna.
- BIETAK, M., and FORSTNER-MÜLLER, I. (mit einem Beitrag von F. van Koppen & K. Radner)
- 2009 Der Hyksospalast bei Tell el-Dab<sup>c</sup>a: Zweite und Dritte Grabungskampagne (Frühling 2008 und Frühling 2009), *E*&*L* 19, 91–119.
- BUCCELLATI, G.
- 1988 The Kingdom and Period of Khana, *BASOR* 270 (May 1988), 43–61.
- BUCCELLATI, G., and KELLY-BUCCELLATI, M.
- 1977a The Terqa Archaeological Project: First Preliminary Report, AAAS 27/28, 71–96.
- 1977b Terqa Preliminary Reports, No. 1: General Introduction and the Stratigraphic Record of the First Two Seasons, Syro-Mesopotamian Studies 1: Issue 3, Malibu.
- 1980 The Jewels of Ninkarrak, Archaeology at UCLA 1, no. 21 (January 1980), Los Angeles.
- 1983 Terqa: The First Eight Seasons, AAAS 33/2, 47-67.
- 1997 Terqa, 188–190, in: E.M. MEYERS (ed.), *The Oxford Encyclopedia of Archaeology in the Near East*, New York and Oxford.
- in prep. Terqa Excavation Reports: Area C, The Temple of Ninkarrak and the "House of Puzurum," Terqa Final Reports, Bibliotheca Mesopotamica, Malibu.
- BURKE, A.A.
- 2008 *"Walled up to Heaven": The Evolution of Middle Bronze Age Fortification Strategies in the Levant, Stud*ies in the Archaeology and History of the Levant 4, Winona Lake.
- CHARPIN, D.
- 2002 Chroniques du Moyen-Euphrate, 1: Le "royaume de Hana": textes et histoire, *RA* 96, 61–92.
- 2004 Histoire politique du Proche-Orient amorrite (2002–1595), 25–480, in: D. CHARPIN, D.O. EDZARD and M. STOL (eds.), *Mesopotamien: Die Altbabylonische Zeit*, OBO 160/4, Fribourg - Göttingen.
- CHAVALAS, M.
- 1996 Terqa and the Kingdom of Khana, *BA* 59/2, 90–103.
- CHÉHAB, M.
- 1949/50 "Chroniques", BMBeyr 9, 107-117.
- 1968 Relations entre l'Égypte et la Phénicie des origines à Oun-Amoun, 1–8, in: W.A. WARD (ed.), *The Role of the Phoenicians in the Interaction of Mediter*-

ranean Civilizations. Papers presented at the American University of Beirut, March 1967, Beirut.

- 1983 Découvertes phéniciennes au Liban, 165–172, in: Atti del I Congresso Internazionale di Studi Fenici e Punici, Roma 5–10 Novembre 1979, Roma.
- COLBOW, G.
- 2000 Middle, Low or Ultra-Low? The State of Research into 2nd Millennium BC Chronology, with Special Reference to Syrian Glyptic Evidence, *Akkadica* 119–120, 117–135.
- CONTENAU, G.
- 1924 Deuxième mission archéologique a Sidon (1920), Syria 5, 123–134.

DIETRICH, M.

2003 Zu den Urkunden aus dem Land Hana: Bemerkungen zu A.H. Podanys Buch über die Geschichte und Kultur eines mitteleuphratischen Regionalkönigtums im 2. Jt. v. Chr., *UF* 33, 641–656.

DOSSIN, G.

- 1939 Les archives économiques du palais de Mari, *Syria* 20, 97–113.
- 1954/55 Le sceau-cylindre de Dêr-Khabiyeh, AAAS 4/5, 39–44.
- DUNAND, M.
- 1937/39 Fouilles de Byblos, 1926-1932; Vol. I, Paris.
- 1950/54 Fouilles de Byblos, 1933-1938; Vol. II, Paris.
- EGGLER, J., and KEEL, O.
- 2006 Corpus der Siegel-Amulette aus Jordanien, OBA SA 25, Fribourg/Göttingen.
- FISCHER, P.M., and KEEL, O.
- 1995 The Sahem Tomb: The Scarabs, *ZDPV* 111/2, 135–150.
- FRANKENA, R., and SEIDL, U.
- 1957/71 "Gula", 695–697, Reallexikon der Assyriologie und Vorderasiatischen Archäologie, Dritter Band (Fabel–Gyges), Berlin.
- GARDINER, A.H.
- 1957<sup>3</sup> Egyptian Grammar: Being an Introduction to the Study of Hieroglyphs, Oxford.
- GENZ, H., and SADER, H.
- in press Tell Hizzin: A Preliminary Study of the Material, *BAAL* 12.
- GERSTENBLITH, P.
- 1983 The Levant at the Beginning of the Middle Bronze Age, ASOR Dissertation Series 5, Winona Lake.

GUALANDI, G.

- 1997 Terqa. Rapport préliminaire (1987–1989). Les sceaux cylindres, étude préliminaire, *MARI* 8, 149–157.
- 1998 Terqa Glyptic Data Highly Support a Low Chronology, Nouvelles Assyriologiques Brèves et Utilitaires (N.A.B.U.) 1998/4, no. 137, 133–134.

GUIGUES, P.E.

1937 Lébé<sup>c</sup>a, Kafer-Ğarra, Qrayé: nécropoles de la région sidonienne, *BMBeyr* I, 35–76.

Herzfeld, E.

1910 Hana et Mari, RA 2, 131–139.

HORNUNG, E., and STAEHELIN, E.

- 1976 Skarabäen und andere Siegelamulette aus Basler Sammlungen, Ägyptische Denkmäler in der Schweiz, Band 1, Mainz.
- JOANNÉS, F.
- 1997 Palmyre et les routes du désert au début du deuxième millénaire av. J.-C., *MARI* 8, 393–415.

JOSEPHSON HESSE, K.

2008 Aspects of Intercultural Relations in the Old Babylonian Period: The Contacts Between Mari and Hazor as a Case Study, 31–47, in: M. LÖNNQVIST (ed.), Jebel Bishri in Context: Introduction to the Archaeological Studies and the Neighbourhood of Jebel Bishri in Central Syria. Proceedings of a Nordic Research Training Seminar in Syria, May 2004, BAR International Series 1817, Oxford.

KEEL, O.

- 1995 Corpus der Stempelsiegel-Amulette aus Palästina/Israel. Von den Anfängen bis zur Perserzeit: Einleitung, OBO SA 10, Fribourg/Göttingen.
- 1997 Corpus der Stempelsiegel-Amulette aus Palästina/Israel. Von den Anfängen bis zur Perserzeit: Katalog/Band 1. Von Tell Abu Farag bis Atlit, OBO SA 13, Fribourg/Göttingen.
- 2004 Some of the Earliest Groups of Locally Produced Scarabs from Palestine, 73–101, in: M. BIETAK and E. CZERNY (eds.) 2004.

KELLY-BUCCELLATI, M., and SHELBY, W.R.

2007 Middle Euphrates Ceramics in the Third and Second Millennia: a View from Terqa, 119–154, in: M.
AL-MAQDISSI, V. MATIOAN and C. NICOLLE (eds.), Céramique de l'age du Bronze en Syrie II: L'Euphrate et la région de Jézireh, BAH 180, Beirut.

KITCHEN, K.A.

1967 Byblos, Egypt and Mari in the Early Second Millennium B.C., *Orientalia* 36, 39–54.

LIGGETT, R.M.

- 1982 Ancient Terqa and Its Temple of Ninkarrak: The Excavations of the Fifth and Sixth Seasons, *Near Eastern Archaeological Society Bulletin* 19, 5–25.
- LOFFET, H.C.
- 2003 Examination of Several Scarabs from Sidon 2002 Season of Excavation, *AHL* 18, 26–30.
- 2004 Examination of Several Scarabs from Sidon 2002 Season of Excavation, 146–153, in: C. DOUMET-SERHAL et al. (eds.), Decade: A Decade of Archaeology and History in the Lebanon, Beirut.

#### MACALISTER, R.A.S.

1912 Excavations of Gezer 1902–1905 and 1907–1909 (vols. I–III), London. MACKAY, E.J.H., and MURRAY, R.A.

1952 Ancient Gaza V, London.

MAEIR, A.M.

2000 The Political and Economic Status of MB II Hazor and MB Trade: An Inter- and Intra-Regional View, *PEQ* 132/1, 37–58.

MALLET, J.

- 1988 *Tell el-Farah II, 2. Le Bronze Moyen*, Editions Recherches sur les Civilisations 66, Paris.
- MATTHIAE, P.

1981 Ebla: An Empire Rediscovered, Garden City.

MEBERT, J.

2009 Die Venustafel des Ammī-saduqa und ihre Bedeutung für die astronomische Datierung der altbabylonischen Zeit, AfO, Beiheft 31, Vienna.

MLINAR, C.

- 2001 Die Skarabäen aus dem Grabungsareal A/IIo/14–A/II-p/15 von Tell el-Dab<sup>c</sup>a, E&L 11, 223– 264.
- 2004a Scarabs from Sidon 2002 Season of Excavation: Additional Notes, 153, in: C. DOUMET-SERHAL et al. (eds.), Decade: A Decade of Archaeology and History in the Lebanon, Beirut.
- 2004b The Scarab Workshops of Tell el-Dab<sup>c</sup>a, 107–140, in: M. BIETAK and E. CZERNY (eds.) 2004.
- 2009 Scarabs from Sidon, AHL 29, 23–45.

Moussli, M.M.

1985 Fouilles d'As-Sour, Syria 62, 132.

NEWBERRY, P.E.

1907 Scarab-shaped Seals, Catalogue Général des Antiquités Égyptiennes du Musée du Caire, Nos. 36001–37521, vol. 32, London.

NICOLLE, C.

2002 La céramique de l'âge du Bronze en Damascéne,
51–64, in: M. AL-MAQDISSI, V. MATIOAN and C. NICOLLE (eds.), Céramique de l'age du Bronze en Syrie I: La Syrie du Sud et al Vallée de l'Oronte, BAH 161, Beirut.

NIGRO, L.

- 2002 The MB Pottery Horizon of Tell Mardikh/Ancient Ebla in a Chronological Perspective, 297–328, in:
  M. BIETAK (ed.), The Middle Bronze Age in the Levant: Proceedings of an International Conference on MB IIA Ceramic Material, Vienna, 24<sup>th</sup>–26<sup>th</sup> of January 2001, CChEM 3, Vienna.
- 2009 The Eighteen Century BC Princes of Byblos and Ebla and the Chronology of the Middle Bronze Age, 159–175, in: DGA LIBAN (eds.), Interconnections in the Eastern Mediterranean: Lebanon in the Bronze and Iron Ages, Proceedings of the International Symposium Beirut 2008, BAAL hors-série VI, Beirut.

NOVÁK, M.

2007 Mittani Empire and the Question of Absolute Chronology: Some Archaeological Considerations, 389–401, in: M. BIETAK and E. CZERNY (eds.), 2007.

PETRIE, W.M.F.

- 1925 Buttons and Design Scarabs: Illustrated by the Egyptian Collection in University College, London, London.
- 1931 Ancient Gaza I (Tell el Ajjūl), London.
- 1934 Ancient Gaza IV (Tell el Ajjūl), London.

PIENTKA, R.

1998 Die spätaltbabylonische Zeit (Abiešuh bis Samsuditana): Quellen, Jahresdaten, Geschichte (= Imgula 2), Münster.

#### PITARD, W.T.

- 1986 Is the Area of Apum-Damascus Mentioned in the Mari Archives?, *BASOR* 264, 73–77.
- 1987 Ancient Damascus, Winona Lake.

PODANY, A.H.

- 1991/93 A Middle Babylonian Date for the Hana Kingdom, JCS 43, 53–62.
- 2002 The Land of Hana: Kings, Chronology, and Scribal Tradition, Bethesda, Maryland.
- 2010 Brotherhood of Kings: How International Relations Shaped the Ancient Near East, Cambridge.

PODANY, A.H, BECKMAN, G.M., and COLBOW, G.

1991/93 An Adoption and Inheritance Contract from the Reign of Iggid-Lim of Hana, *JCS* 43–45, 39–51.

PRUZSINSZKY, R.

- 2005 Ein Bibliographischer Wegweiser zur Absoluten Mesopotamischen Chronologie des 2. Jts. v. Chr., E&L 15, 181–201.
- 2009 Mesopotamian Chronology of the 2<sup>nd</sup> Millenium B.C.: An Introduction to the Textual Evidence and Related Chronological Issues, CChEM 22, Vienna.
- PORADA, E.
- 1966 Les cylindres de la jarre Montet, Syria 43, 243–258.

POSENER, G.

1940 Princes et pays d'Asie et de Nubie. Textes hiératiques sur des figurines d'envoûtement du Moyen Empire, Brussels.

RECULEAU, H.

2010 The Lower Habur before the Assyrians: Settlement and Land Use in the First Half of the Second Millennium BCE, in: H. KÜHNE (eds.), Dur-Katlimmu 2008 and Beyond, Studia Chaburensia 1, 187–215.

ROUAULT, O.

- 1984 Terqa Final Reports No. 1: L'Archive de Puzurum (= Bibliotheca Mesopotamica 16), Malibu.
- 1991 "Terqa", in: H. WEISS, Archaeology in Syria, *AJA* 95, 727–729.
- 1992 Cultures locales et influences extérieures: le cas de Terqa, *SMEA* 30, 247–256.
- 1994 "Terqa", in: H. WEISS, Archaeology in Syria, *AJA* 98, 142–143.

- 1998 Recherches récentes à Tell Ashara-Terqa (1991–1995), 313–330, in: M. LEBEAU (ed.), About Subartu: Studies Devoted to Upper Mesopotamia. Vol. 1: Landscape, Archaeology, Settlement, Subartu IV/1, Turnhout.
- 2001 Terqa et sa region (6<sup>e</sup>-1<sup>er</sup> millénaires av. J.-C.), *Akkadica* 122, 1-26.
- 2004 Chronological Problems Concerning the Middle-Euphrates During the Bronze Age, 51–59, in: H. HUNGER and R. PRUZSINSZKY (eds.), Mesopotamian Dark Age Revisited: Proceedings of an International Conference of SCIEM 2000, Vienna 8<sup>th</sup>-9<sup>th</sup> November 2002, CChEM 6, Vienna.
- ROUAULT, O. et al.
- 1997 Terqa: Rapport préliminaire (1987–1989) [Dossier: Recherches sur Terqa], *MARI* 8, 53–158.

Rowe, A.

1936 A Catalogue of Egyptian Scarabs: Scaraboids, Seals and Amulets in the Palestine Archaeological Museum, Cairo.

SADER, H.

- 2009 Palace Architecture in Tell el-Burak Lebanon: Some Evidence for Egypto-Mesopotamian-Levantine Interconnections, 177–185, in: DGA LIBAN (eds.), Interconnections in the Eastern Mediterranean: Lebanon in the Bronze and Iron Ages, Proceedings of the International Symposium Beirut 2008, BAAL horssérie VI, Beirut.
- 2010 Tell Hizzin: Digging Up New Materials from an Old Excavation, 635–649, in: P. MATTHIAE, F. PIN-NOCK, L. NIGRO, and N. MARCHETTI (eds.), Proceedings of the 6<sup>th</sup> International Congress on the Archaeology of the Ancient Near East, May, 5<sup>th</sup>-10<sup>th</sup> 2008, "Sapienza" – Università di Roma, Volume 2: Excavations, Surveys and Restorations: Reports on Recent Field Archaeology in the Near East, Wiesbaden.

SARTORI, N.

2009 Die Siegel aus Areal F/II in Tell el-Dab<sup>c</sup>a. Erster Vorbericht, *E&L* 19, 281–292.

Schaeffer, C.F.-A.

- 1932 Les fouilles de Minet-el-Beida et de Ras-Shamra. Troisième campagne (printemps 1931). Rapport sommaire, Syria 13, 1–27.
- 1939 Ras Shamra et le monde Égéen, 53–106, in: C.F.-A. SCHAEFFER, Ugartica I, Études relatives aux découvertes de Ras Shamra.

SHIBATA, D.

2010 Continuity of Local Tradition in the Middle Habur Region in the 2<sup>nd</sup> Millennium B.C.: The Local Calendat of Tābetu in the Middle Assyrian Period, 217–239, in: H. KÜHNE (ed.), *Dur-Katlimmu 2008 and Beyond*, Studia Chaburensia 1, Wiesbaden.

SHIBATA, D., and YAMADA, S.

2009 The Cuneiform Texts from the 2007 Excavations at Tell Taban: A Preliminary Report, 87–109, in:

H. NUMOTO (ed.), Excavations at Tell Taban, Hassake, Syria: Preliminary Report on the 2007 Season of Excavations, and the Study of Old Babylonian and Middle Assyrian Texts, Tokyo.

STANCAVAGE, M.T.

in prep. *The Beads of the Temple of Ninkarrak*, Terqa Final Reports, Vol. 3, Bibliotheca Mesopotamica, Malibu.

Stock, H.

1963 Der Hyksos Chian in Boğazköy, MDOG 94, 73-80.

TALLON, M.S.J.

1956 Une nouvelle enceinte antique en Émésêne, AAAS 6, 51–62.

TARAQJI, A.F.

- 1999 Nouvelles découvertes sur les relations avec l'Égypte à Tell Sakka at à Keswé, dans la région de Damas, BSFE 144, 27–43.
- 2008 Wall Painting Fragments: Tell Sakka, 128–129, in: J. ARUZ, K. BENZEL and J.M. EVANS (eds.), *Beyond Babylon: Art, Trade, and Diplomacy in the Second Millennium B.C.* (Exhibition Catalog New York, Metropolitan Museum), New York.

THUREAU-DANGIN, F.

- 1897 Tablettes chaldéennes inédites, RA 4, 69–78.
- 1908 Un nouveau roi de Hana, OLZ 11, 93.
- 1909 Un contrat de Hana, Journal Asiatique II/1909, 149–155.

THUREAU-DANGIN, F., and DHORME, P.

1924 Cinq jours de fouilles à 'Ashârah (7–11 Septembre 1923), *Syria* 5, 265–293.

TUBB, J.N.

1980 A Reconsideration of the Date of the Second Millennium Pottery from the Recent Excavations at Terqa, *Levant* 12, 61–68.

TUFNELL, O.

- 1975/76 Tomb 66 at Ruweise, near Sidon, *Berytus* 24, 5–25.
- 1984 Studies on Scarab Seals II: Scarab Seals and Their Contribution to History in the Early Second Millennium B.C., vols. I/II, Warminster.

VAN KOPPEN, F.

- 2007 Syrian Trade Routes and MB II Hazor, 367–374, in: M. BIETAK and E. CZERNY (eds.), 2007.
- VAN KOPPEN, F., and RADNER, K.
- 2009 Ein Tontafelfragment aus der diplomatischen Korrespondenz der Hyksosherrscher mit Babylonien, 115–118, in: BIETAK and FORSTNER-MÜLLER 2009.

VILLARD, P.

1986 Un roi de Mari a Ugarit, UF 18, 387-412.

WARBURTON, D.

2000 Synchronizing the Chronology of Bronze Age Western Asia with Egypt, *Akkadica* 119–120, 33–76.

WARD, W.A.

1966 Scarabs, Seals and Cylinders from Two Tombs at Amman, *ADAJ* 11, 5–18.

WEINSTEIN, J.M.

- 1975 Egyptian Relations with Palestine in the Middle Kingdom, *BASOR* 217, 1–16.
- 1996 A Wolf in Sheep's Clothing: How the High Chronology Became the Middle Chronology, BASOR 304, 55–63.

YAMADA, S.

- 2008 A Preliminary Report on the Old Babylonian Texts from the Excavations at Tell Taban in the 2005 and 2006 Seasons: The Middle Euphrates and Habur Areas in the Post-Hammurabi Period, *al-Rā fidān* 29, 47–62.
- 2010 Administration and Society in the City of Tābatum as Seen in the Old Babylonian Texts from Tell Taban, al-Rāfidān Special Issue 2010: Formation of Tribal Communities, Integrated Research in the Middle Euphrates, Syria, 247–252.

ZIEGLER, N.

2007 Les données des archives royales de Mari sur le milieu naturel et l'occupation humaine en Syrie centrale, 311–318, in: D. MORANDI-BONACOSSI (ed.), Urban and Natural Landscapes of an Ancient Syrian Capital: Settlement and Environment at Tell Mishrifeh/Qatna and in Central-Western Syria, Studi Archeologici su Qatna I, Udine.